

TOWN OF ZEBULON JOINT PUBLIC HEARING ZEBULON BOARD OF COMMISSIONERS AND ZEBULON PLANNING BOARD April 8, 2024 6:00 PM

- I. CALL TO ORDER
- II. APPROVAL OF THE AGENDA
- III. NEW BUSINESS
 - **a.** Conditional Zoning 2024-01 24/7 Fitness. Request to rezone 108 Pearces Rd (PIN#2706014224) and 301 Jones Street (PIN#2706015099) from Residential Suburban (R2) to General Commercial Conditional (GC-C) for the development of a Fitness Center and two retail tenant spaces.
- IV. ADJOURNMENT



STAFF REPORT CONDITIONAL ZONING 2024-04 24/7 FITNESS CLUB APRIL 8, 2024

Topic: CZ 2024-01 – 24/7 Fitness Club

Speaker: Catherine Farrell CZO, Planner II

From: Michael J. Clark, CZO, AICP, Planning Director

Prepared by: Catherine Farrell CZO, Planner II

Approved by: Joseph M. Moore II, PE, Town Manager

Executive Summary:

The Board of Commissioners will consider a Conditional Zoning Map Amendment for 108 Pearces Rd (PIN#2706014224) and 301 Jones Street (PIN#2706015099). This is a legislative case.

Background:

The Applicant, Brian O'Kane requests rezoning of two parcels totaling 1.915-acre from Residential Suburban (R2) District to General Commercial Conditional (GC-C) District for the development of a Fitness Center.

The properties are located between Jones St and Pearces Road with frontages on both roads.

Discussion:

Unified Development Ordinance (UDO) Section 2.2.6.K provides the following standards for the Board to base their decision on the rezoning request:

- Whether the proposed conditional rezoning advances the public health, safety, or welfare;
- 2. Whether and the extent to which the proposed conditional rezoning is appropriate for its proposed location, and is consistent with the purposes, goals, objectives, and policies of the Town's adopted policy guidance;
- Whether an approval of the conditional rezoning is reasonable and in the public interest:
- 4. Whether and the extent to which the concept plan associated with the conditional rezoning is consistent with this Ordinance; and
- 5. Any other factors as the Board of Commissioners may determine to be relevant.

Policy Analysis:

Comprehensive Land Use Plan:

The Future Land Use and Character Map designates the future use of the property as Suburban Commercial (SC) The SC designation is a designation that involves commercial developments, whether at a neighborhood-focused or larger scale, that stand apart from most auto-oriented contemporary development. (re. Grow Zebulon: Comprehensive Land Use Plan (Land Use and Development section pg.17)).

Being a commercial use and by providing pedestrian improvements on site, staff find that the applicant has proposed a site that is consistent with the Comprehensive Land Use Plan.



STAFF REPORT CONDITIONAL ZONING 2024-04 24/7 FITNESS CLUB APRIL 8, 2024

<u>Unified Development Ordinance:</u>

The Applicant proposes limiting the uses to Gymnasium/ Fitness Center and Retail Use, Other. The Applicant has proposed site design, architecture conditions and additional development conditions for the Board to consider (see Attachments).

All conditions and details on the concept plan meet the spirit and intent of the UDO. If approved, the applicant would proceed with Technical Review Committee (TRC) review of final site plan and construction drawings before development can begin.

Financial Analysis:

Rezoning the property to GC-C will allow the applicant to develop a Gymnasium/Fitness Center. This site will support a business that is moving from another location in town. The approval of this project will keep an existing business in town minimizing the economic impact of its relocation.

Any infrastructure extension and connection costs would be paid by the developer when the property is developed.

Staff Recommendation:

Staff recommends seeking public input during a joint public hearing and referring the matter to the Planning Board for recommendation.

Attachments:

- 1. Application, Conditions, Site Plan, Building Elevations, and Landscape Plan
- 2. Future Land Use and Character Map
- 3. Aerial Map
- 4. Zoning Map
- 5. Site Pictures
- 6. Utility Allocation Policy Worksheet
- 7. Public Hearing Notification Affidavit

Attachment 1 CZ 2024-01



Town of Zebulon

Planning Department

1003 N. Arendell Avenue, Zebulon, NC 27597 Phone: (919) 823-1810 Fax: (919) 887-2824 www.townofzebulon.org

CONDITIONAL REZONING MAP AMENDMENT PETITION

GENERAL INFORMATION:

In cases where the standards of a general use zoning district are inadequate to ensure that development allowed by the district will conform to the Town's adopted plans or to appropriately address the impacts expected to be generated by development, a landowner may apply for a conditional rezoning in accordance with Section 2.2.6 of the Unified Development Ordinance. The conditional rezoning, if approved, establishes a parallel conditional zoning district that is equivalent to a corresponding general use zoning district, except as modified through additional conditions restrictions that the applicant and Town mutually agree are necessary to ensure conformance with adopted plans and to adequately address expected development impacts.

INSTRUCTIONS:

PRE-APPLICATION MEETING: A pre-application meeting with staff in accordance with Section 2.3.2 of the UDO to verify the application requirements, processes, and procedures regarding a proposed request. To schedule a meeting, applicants must e-mail a pdf map, drawing, model, site or sketch plan to Planning Director Michael Clark (mclark@TownofZebulon.org) no later than five (5) working days prior to the desired meeting day.

NEIGHBORHOOD MEETING: Neighborhood meetings are required in accordance with Section 2.3.4 of the UDO prior to application submission. The applicant is required to notify property owners and any neighborhood association that represents citizens within that area within 300 feet of the subject property via first class mail a minimum of 10 days in advance of the neighborhood meeting. The applicant shall use their own return address on the envelopes as the meeting is a private meeting between the developer and the neighbors. The applicant shall submit the "Certified List of Property Owners" and "Neighborhood Meeting Packet" forms included on the Town's website with their initial submittal.

ANNEXATION REQUIREMENTS: If a property or portion thereof subject to this rezoning is outside the corporate limits and ETJ, an annexation petition is **required** to be submitted on the same day as this application in accordance with section 2.2.2 of the UDO.



APPLICATION PROCEDURE: The applicant requesting a Conditional Rezoning Map Amendment must submit an application through the Town of Zebulon IDT Web Portal. As noted below some materials must be brought in person to the Zebulon Planning Department to complete the application process. Access to IDT can be found on the Town of Zebulon Website or through this link (https://townofzebulon.idtplans.com/secure/)

- Materials to Submit through the Town of Zebulon IDT Web Portal:
 - Completed Application Form
 - o PDF Plan Set (see site plan checklist)
 - One (1) Legal Description (metes and bounds) of subject property
 - o Registered survey of subject property
 - Certified List of Property Owners within 750 feet of subject property
 - o Owner's Consent Form
 - Neighborhood Meeting Packet
 - Utility Allocation Checklist

- Materials to Submit in Person with the Town of Zebulon Planning Department:
 - o 2 Full Size Plan Sets
 - Stamped envelopes addressed to Certified List of Property Owners all the homeowners associations of those properties within 750 feet of the outer boundary subject property or properties. Affixed with the following return address:

Town of Zebulon Planning Department 1003 N. Arendell Ave Zebulon, NC 27597

 Petition Fee (Please See Fee Schedule)
 (Can be paid online but applicants must let Planning Staff know prior to paying)

PUBLIC HEARING PROCEDURE: Upon submittal of a complete application, the Planning Department will schedule the application for a joint public hearing before the Planning Board and the Board of Commissioners. APPLICANTS ARE STRONGLY ENCOURAGED TO CONTACT PLANNING STAFF AS SOON AS POSSIBLE TO ADDRESS ANY QUESTIONS ABOUT THE PUBLIC HEARING. Notices of the public hearing will be mailed to all adjacent property owners of the property being considered for a Conditional Rezoning Map Amendment. At the public hearing, the applicant, proponents, and opponents will be given the opportunity to offer evidence in favor of or against the proposal. After completion of the public hearing, the Planning Board will deliberate and forward its recommendation to the Board of Commissioners for final consideration. Deadline dates and Joint Public Hearing dates can be found on the Town of Zebulon's website.



PART 1. DESCRIPTION OF REQUEST Street Address of the Property:	LIFIC	PERTY		
301 Jones Street and 108 Pearces			Acreage:	
Parcel Identification Number (NC PIN):	1106	Deed Book:	1.915	
2706-01-5099 and 2706-01-4224		19356	Deed Page(s):	
Existing Zoning of the Property:		Proposed Zoning of the Property:	037	
R2			nmercial Conditional (GC-C)	
Existing Use of the Property:		Proposed Use of the Property:	Ooriditiorial	(60-0)
Vacant		Gymnasium / Fil		
Reason for Conditional Rezoning:		Gymnasium / Fitness (Center and R	etail Use, Oth
retail space as indicated on the conceptual				
PART 2. APPLICANT/AGENT INFORM Name of Applicant/Agent: O'Kane and Associates, PLLC (Bria				
Street Address of Applicant/Agent: 07 Union Drive, Suite 202				
^{City:} Vashington		State:	Zip Code:	
Email of Applicant/Agent:		NC	27889	
orian@okaneandassociates.com	n	Telephone Number of Applicant/Agent: 252-702-1910	Fax Number of A	pplicant/Agent:
Are you the owner of the property? Are you the owner's agent?		Note: If you are not the arm	647-	
□ Yes □ No □ Yes □	No	Note: If you are not the owner of Owner's consent and signature giapplication.	ving you permission	must obtain the on to submit this
PART 3. PROPERTY OWNER INFORM		application.	ving you permissio	must obtain the n to submit this
PART 3. PROPERTY OWNER INFORM		application.	ving you permissio	must obtain the on to submit this
PART 3. PROPERTY OWNER INFORM ame of Property Owner: CG Enterprises of NC LLC		application.	ving you permission	must obtain the n to submit this
PART 3. PROPERTY OWNER INFORM ame of Property Owner: G Enterprises of NC LLC rect Address of Property Owner: 609 Whispering Meadows Drive		application.	ving you permissio	must obtain the on to submit this
PART 3. PROPERTY OWNER INFORM ame of Property Owner: GG Enterprises of NC LLC reet Address of Property Owner: 609 Whispering Meadows Drive by:	State:	application.	ving you permission	must obtain the on to submit this
PART 3. PROPERTY OWNER INFORM ame of Property Owner: G Enterprises of NC LLC rect Address of Property Owner: 609 Whispering Meadows Drive rity: ebulon	State:	application.	Zip Code:	on to submit this
PART 3. PROPERTY OWNER INFORM ame of Property Owner: CG Enterprises of NC LLC reet Address of Property Owner: 609 Whispering Meadows Drive rety: ebulon mail of Property Owner:	State: NC Teleph	application. N hone Number of Property Owner:	Zip Code: 27597 Fax Number of Pro	on to submit this
PART 3. PROPERTY OWNER INFORM ame of Property Owner: G Enterprises of NC LLC reet Address of Property Owner: 609 Whispering Meadows Drive day: ebulon mail of Property Owner: ur_gin@msn.com thereby state that the facts related in this application forrect, and accurate to the best of my knowledge.	State: NC Telepi	application. N hone Number of Property Owner: 0-309-4479	Zip Code: 27597 Fax Number of Pro	perty Owner:
PART 3. PROPERTY OWNER INFORM ame of Property Owner: G Enterprises of NC LLC reet Address of Property Owner: 609 Whispering Meadows Drive day: ebulon mail of Property Owner: ur_gin@msn.com thereby state that the facts related in this application forrect, and accurate to the best of my knowledge.	State: NC Telepi	application. N hone Number of Property Owner: 0-309-4479 ny documents submitted here	Zip Code: 27597 Fax Number of Pro	perty Owner:
PART 3. PROPERTY OWNER INFORM ame of Property Owner: GG Enterprises of NC LLC reet Address of Property Owner: 609 Whispering Meadows Drive ty: ebulon mail of Property Owner: ur_gin@msn.com thereby state that the facts related in this application forrect, and accurate to the best of my knowledge.	State: NC Telepi 47(application. N hone Number of Property Owner: 0-309-4479 ny documents submitted here Print Name:	Zip Code: 27597 Fax Number of Pro	perty Owner: Dete, true, Date:
PART 3. PROPERTY OWNER INFORM ame of Property Owner: CG Enterprises of NC LLC reet Address of Property Owner: 609 Whispering Meadows Drive rebulon real of Property Owner: Ur_gin@msn.com thereby state that the facts related in this application forrect, and accurate to the best of my knowledge. reginature of Applicant:	State: NC Telepl 47(application. None Number of Property Owner: O-309-4479 The print Name: Brian O'Kane	Zip Code: 27597 Fax Number of Pro	perty Owner:
PART 3. PROPERTY OWNER INFORM	State: NC Telept 47(application. N hone Number of Property Owner: 0-309-4479 ny documents submitted here Print Name:	Zip Code: 27597 Fax Number of Pro	perty Owner: Dete, true, Date:

APPLICATION FOR



CONDITIONAL REZONING MAP AMENDMENT LEGISLATIVE CONSIDERATIONS – CONDITIONAL REZONING

The applicant shall propose site-specific standards and conditions that take into account the following considerations, which are considerations that are relevant to the legislative determination of whether or not the proposed conditional zoning district rezoning is in the public interest. Therese considerations do not exclude the legislative consideration of any other factor that is relevant to the public interest. Failure to adequately address the findings below may result in denial of the application. Please attach additional pages if necessary. The petition is justified based on the facts as they relate to the Standards in Section 2.2.6.K of the UDO as follows:

1. Please explain how the proposed Conditional Rezoning advances the public health, safety, or welfare

The proposed use of a fitness center will encourage health and wellness for the residents of Zebulon. The proposed development will provide Town residents with a gym and retail space near higher density residential developments. Furthermore, the proposed site plan provides pedestrian connectivity from Jones Street to Pearces Road through the site to provide safe pedestrian movement through this section of town.

2. Please explain how the proposed conditional rezoning is appropriate for its proposed location, and is consistent with the purposes, goals, objectives, and policies of the town's adopted policy guidance;

The proposed conditional rezoning of General Commercial with the use of a fitness center and retail space is consistent with the Comprehensive Land Use Plan providing retail and a fitness center within close proximity to the Town's Urban Core. The proposed rezoning plan is consistent with the Zebulon Comprehensive Plan (Future Land Use and Character Map) which indicates a future land use of Suburban Commercial (SC) for this site.

3. Please explain how an approval of the conditional rezoning is reasonable and in the public interest;

The approval of the conditional rezoning will provide residents with a fitness center and retail space to support the residential growth of the area.

4. Please explain how the concept plan associated with the conditional rezoning is consistent with this Ordinance;

The concept plan meets the development standards set forth in the ordinance.

5. Please explain how the proposed conditional rezoning addresses any other factors as the Board of Commissioners may determine to be relevant. These include but are not limited to the proposed uses requested and any requested deviations and proposed alternative means of compliance.

The proposed conditional rezoning of General Commercial with the use of a fitness center and retail space is consistent with the Comprehensive Land Use Plan providing retail and a fitness center within close proximity to the Town's Urban Core. The proposed rezoning plan is consistent with the Zebulon Comprehensive Plan (Future Land Use and Character Map) which indicates a future land use of Suburban Commercial (SC) for this site.



CONCEPT PLAN REQUIREMENTS

Every applicant requesting a Conditional Zoning Amendment shall submit 8 copies and 1 pdf (email or USB Drive) of a concept plan drawing with the application for a Conditional Rezoning. The concept plan shall contain sufficient information to adequately determine the type of development being proposed. The concept plan drawing shall include, at a minimum, the following features unless otherwise specified by the Planning Department:

CHECK IF **SUBMITTED**

ITEM		
1.	Plot plan showing all existing and planned structures, building setback lines, perimeter	Χ
	boundaries, and easements.	
2.	Elevation drawings of all buildings indicating the proposed exterior finish materials.	X
3.	Landscaping plan, lighting, fencing, screening, and walls, indicating all heights and	X
4	locations.	X
4.	Location of all ingress and egress.	
5.	Off-street parking and loading facilities, with calculations showing how the quantities were obtained.	X
6.	All pedestrian walks and open areas for use by residents, tenants, or the public.	<u>X</u>
7.	Proposed land uses indicating areas in square feet.	X
8.	The location and types of all signs, including lighting and heights, with elevation	X
	drawings.	
9.	Existing and/or proposed street names.	X
10.	Proposed potable or reuse water, wastewater connections, and storm sewer line;	X
	proposed grading and drainage patterns; proposed water and sewer allocations.	
11.	Such additional items and conditions, including design standards as the Planning Board	X
	and Board of Commissioners deems necessary.	
12.	Trip generation data and TIA	X



PROPOSED CONDITIONAL USES

An application has been duly filed requesting that the property described in this application be rezoned from R2 . It is understood and acknowledged that if the property is rezoned as requested, the property described in this request will be perpetually bound to the use(s) authorized and subject to such conditions as imposed, unless subsequently changed or amended as provided for in the Unified Development Ordinance. It is further understood and acknowledged that final plans for any specific development to be made pursuant to any such Conditional Zoning shall be submitted for site or subdivision plan approval. Use additional pages as needed.

The Rezoned Lands may be used for, and only for, the uses listed immediately below. The permitted uses are subject to the limitations and regulations stated in the Use Table and any additional limitations or regulations stated below. For convenience, some relevant sections of the Unified Development may be referenced; such references do not imply that other sections of the Unified Development Ordinance do not apply.

1.	Gymnasium / Fitness Center	25.	
2.	Retail Use, Other	26.	
3.		27.	
4.		28.	
5.		29.	
6.		30.	
7.		31.	
8.		32.	
9.		33.	
10.		34.	
11.		35.	
12.		36.	
13.		37.	
14.		38.	
15.		39.	
16		40.	
17.		41.	
18.		42.	
19.		43.	
20.		44.	
21.		45.	
22.		46.	
23.		47.	
24.		48.	



PROPOSED DEVELOPMENT CONDITIONS

mons, and proposed a	tternative means or v	comphance. (Attaci	n additional pages as	needed)	



OWNER'S CONSENT FORM

Name of Project:	24/7 Fitness Club	Submittal Date:	11/1/2023	
full name of agent) to act of documents, and to attend indicated above. Furthern	to O'Kane and Associates - Brian O'Kane on my behalf, to submit or have submitte and represent me at all meetings and periode, I hereby give consent to the par e as part of the approval of this applicant	ed this application a public hearings pert ty designated above	aining to the application(a)	
Ordinance, that lands subject approved as part of that appears the land as an amendment with the procedures establicities shall comply with a all other applicable standars specifically listed as condincomplete information provided in the process this application of the process that app	knowledge the property I have an owner that pursuant to Section 2.2.6 M. of ect to a conditional rezoning shall be supplication. These standards, plans, and a to this Ordinance and the Official Zoning shed in this Ordinance. Development local Town policies related to annexation and and regulations of the UDO will itions or deviations as part of this required by me, or my agent will resurt to the Town policies. I action, request, approval or permits. I action, request, approval or permits. I action, request a part of this application for a mposed as part of the approval of this application for the provided that the provided shall be suppressed as part of the approval of this application for a mposed as part of the approval of this application.	the Town of Zebu bject to all the stand approved conditions g Map and may only cated outside the To and the extension of remain applicable the test. I understand the lt in the denial, re- knowledge that add of Zebulon to publicate the conditions of the condi-	alon Unified Development dards, conditions, and plans are perpetually binding on y be changed in accordance own of Zebulon's corporate f utilities. I understand that to the subject lands unless hat any false, inaccurate or vocation or administrative itional information may be	
Custos A.	CG Enterprises of NC		11/1/2023	
Signature of Own	er Print Name		Date	
CERTIFICATION OF PROPERTY OWNER I hereby certify the statements or information made in any paper or plans submitted herewith are true and correct to the best of my knowledge. I understand this application, related material and all attachments become official records of the Planning Department of the Town of Zebulon, North Carolina, and will not be returned.				
Curte He	CG Enterprises of NC		11/1/2023	
Signature of Own	Print Name		Date	

^{*}Owner of record as shown by the Wake County Revenue Department (www.wakegov.com). An option to purchase does not constitute ownership. If ownership has been recently transferred, a copy of the deed must accompany this form.



ADJACENT OWNERS AND HOA CONTACTS:

Provide a certified list of property owners subject to this application and all properties owners within 150-feet feet of the subject property, and any HOA Contacts for developments which fall within 300-feet of the subject property.

Parcel Address	Parcel ID Number	Owner's Name

HOA Contacts:

Development Name	Contact Name	Contact Address

Rezoning Conditions:

- Developer will prepare a Traffic Impact Analysis (TIA) in accordance with the Town of Zebulon
 Unified Development Ordinance for review and approval by the Town of Zebulon and will
 implement required improvements resulting from the TIA.
- 2. The stem length of the parking lot connection to jones street will be as shown on conditional rezoning site plan (Sheet C-2.0) and does not meet the 75' minimum length set forth in udo section 5.1.6.f.
- 3. The total number of parking spaces provided for the project is 79 which is less than the required number of spaces required in table 5.8.4.h of the UDO.
- 4. Modified street building setback along Jones Street to 15'.
- 5. Modified street yard buffer between proposed building and Jones Street to provide pedestrian oriented plaza connection to building.

ABBREVIATIONS:

B/C- BACK OF CURB

B/W - BOTTOM OF WAL

CG- CURB AND GUTTER

CM- CONCRETE MONUMENT

CMP- CORRUGATED METAL PIPE

D.M.P- DOUBLE MERIDIAN DISTANCES

FDC- FIRE DEPARTMENT CONNECTION

HDPE- HIGH DENSITY POLYETHYLENE

HVAC- HEATING, VENTILATION, & AIR

(M)- MEASURED METES & BOUNDS

B/L- BASE LINE

CB- CATCH BASIN

CI- CURB INLET

C/L- CENTERLINE

CO-CLEAN OUT

CY-CUBIC YARD

DB- DEED BOOK

DR-DRIVE

EA - EACH

DS-DOWNSP

ELEC- ELECTRIC

EX- EXISTING

E- ELECTRIC

CONC- CONCRETE

CONN - CONNECTION

CP- CORRUGATED PLASTIC

DIP- DUCTILE IRON PIPE

E BOX- ELECTRICAL BOX

EP-EDGE OF PAVEMENT

E/S- EDGE OF SHOULDER

F/C- FACE OF CURB

FF- FINISHED FLOOR

FH- FIRE HYDRANT

F/L- FLOW LINE

GI- GRATE INLET

GND- GROUND

GV- GAS VALVE

INV- INVERT

GTS- GAS TEST STATION

CONDITIONING

HORIZ- HORIZONTAL

IPF- IRON PIPE FOUND

IRF-IRON ROD FOUND

MECH- MECHANICAL

IPS- IRON PIPE SET

LF- LINEAR FEET

MH- MANHOLE

FL- FIRE LANE

G-GAS

CL- CLASS

AFG- ABOVE FINISHED GRADE

APPR LOC. - APPROXIMATE LOCATION

CBR- CALIFORNIA BEARING RATIO

MIN- MINIMUM

MIN S- MINIMUM SLOPE

MJ- MECHANICAL JOINT

NIC- NOT IN CONTRACT

OHE- OVERHEAD ELECTRIC

OHP- OVERHEAD POWER

PC- POINT OF CURVATURE

PI- POINT OF INTERSECTION

OHT- OVERHEAD TELEPHONE

NTS- NOT TO SCALE

PB- PLAT BOOK

PED-PEDESTAL

PKG - PARKING

P/L- PROPERTY LINE

PP-POWER POLE

PVMT- PAVEMENT

RD-ROOF DRAIN

RJ- RESTRAINED JOINT

SAN-SANITARY SEWER

SDWK-SIDEWALK

SPT-SPOT GRADE

SF- SILT FENCE

STA - STATION

STM-STORM

T- TELEPHONE

T/C-TOP OF CURB

TEL- TELEPHONE

UNK- UNKNOWN

UP- UTILITY POLE

VERT- VERTICAL

W/L- WATER LINE

X-ING- CROSSING

Ø - DIAMETER

YI- YARD INLET

W/- WITH

W - WATER

VAR- VARIABLE

STD-STANDARD

R/W - RIGHT-OF-WAY

PWR-POWER

S-SLOPE

PT- POINT OF TANGENT

PVC- POLYVINYL CHLORIDE

(R)- RECORDED METES & BOUNDS

RCP- REINFORCED CONCRETE PIPE

SS- SANITARY SEWER CONNECTION

STMH- STORM SEWER MANHOLE

UGE- UNDERGROUND ELECTRIC

TCM-TELECOMMUNICATIONS MANHOLE

TBC-TOP BACK OF CURB

VCP- VITRIFIED CLAY PIPE

WUS- WATERS OF THE US

PG-PAGE

PH-PHASE

CONDITIONAL REZONING CONCEPT PLAN

24/7 FITNESS CLUB

301 JONES STREET AND 108 PEARCES ROAD ZEBULON, NC 27597

NOVEMBER 1, 2023

REVISED JANUARY 18, 2024 REVISED MARCH 12, 2024

VICINITY MAP



CG ENTERPRISES OF NC LLC 1609 WHISPERING MEADOWS DRIVE ZEBULON, NC 27597 **CONTACT: CURTIS GINGLES** PHONE: 470-309-4479

DEVELOPER

EMAIL: CUR_GIN@MSN.COM

LANDOWNER

CG ENTERPRISES OF NC LLC 1609 WHISPERING MEADOWS DRIVE ZEBULON, NC 27597 **CONTACT: CURTIS GINGLES** PHONE: 470-309-4479 EMAIL: CUR_GIN@MSN.COM

CIVIL ENGINEER

O'KANE AND ASSOCIATES, PLLC 107 UNION DRIVE, SUITE 202 WASHINGTON, NC 27889 CONTACT: BRIAN O'KANE, PE PHONE: 252-702-1910 EMAIL: BRIAN@OKANEANDASSOCIATES.COM

SHEET INDEX		
DRAWING	<u>TITLE</u>	REVISION DATE
C-0.0	COVER SHEET	03/12/2024
C-1.0	EXISTING CONDITIONS PLAN	03/12/2024
SITE LAYOUT AND UTILITY		
C-2.0	CONCEPTUAL SITE PLAN	03/12/2024
C-3.0	CONCEPTUAL LANDSCAPE PLAN	03/12/2024
ARCHITECTURAL ELEVATIONS (BY OTHERS PROVIDED FOR REFERENCE ONLY)		
A-201	ARCHITECTURAL ELEVATIONS	03/12/2024
		<u>I</u>

TOTAL NUMBER OF DRAWINGS INCLUDED IN SET = 5

2. ALL REQUIRED IMPROVEMENTS SHALL BE CONSTRUCTED IN

ACCORDANCE WITH THE TOWN OF ZEBULON STREET AND STORM DRAINAGE STANDARDS AND SPECIFICATIONS MANUAL.

1. SITE PLAN APPROVAL FROM THE TOWN OF ZEBULON IS REQUIRED FOR

- 3. ALL DEVELOPMENT SHALL COMPLY WITH THE REQUIREMENTS OF THE TOWN OF ZEBULON UNIFIED DEVELOPMENT ORDINANCE (UDO)
- 4. PRIOR TO CONSTRUCTION THE CONTRACTOR SHALL CONFIRM THAT ALL REQUIRED PERMITS, EASEMENT, RIGHT-OF-WAY, AND ENCROACHMENT AGREEMENTS HAVE BEEN OBTAINED.
- 5. THE LAND SURVEYOR RESPONSIBLE FOR STAKING THE IMPROVEMENTS SHALL INDEPENDENTLY VERIFY THE HORIZONTAL AND VERTICAL DATUM FOR THIS PROJECT PRIOR TO CONSTRUCTION.
- 6. REFER TO ARCHITECTURAL AND STRUCTURAL DESIGN PLANS FOR THE
- 7. ALL GRADES, SLOPES TO BUILDING ACCESS/EGRESS POINTS, HANDICAP RAMPS, STRIPING AND PAVEMENT MARKINGS SHALL BE INSTALLED IN ACCORDANCE WITH ADA REQUIREMENTS AND THE NORTH CAROLINA

DESIGN STANDARD NOTES

THIS DEVELOPMENT.

- 1. THIS PROJECT WILL CONNECT TO THE CITY OF RALEIGH PUBLIC WATER
- 2. THIS PROJECT WILL CONNECT TO THE CITY OF RALEIGH PUBLIC SEWER
- 3. THIS PROJECT LIES WITHIN THE TOWN OF ZEBULON'S PLANNING AND ZONING JURISDICTION AND IS SUBJECT TO THE REGULATIONS SI FORTH IN THE TOWN OF ZEBULON UNIFIED DEVELOPMENT ORDINANCE (UDO).
- 4. THIS PROJECT WILL DISTURB MORE THAN 1 ACRE OF LAND AND WILL REQUIRE A LAND DISTURBANCE PERMIT FROM WAKE COUNTY.
- 5. THIS PROJECT WILL REQUIRE A STORMWATER PERMIT FROM WAKE
- 6. ANY WORK PERFORMED WITHIN THE NCDOT RIGHT-OF-WAY WILL REQUIRE THE APPROVAL OF AN ENCROACHMENT AGREEMENT PRIOR TO CONSTRUCTION.

UTILITY ALLOCATION POLICY COMPLIANCE:

SINGLE USE RETAIL- 40 POINTS
- REFER TO SHEET C-2.0

BONUS POINTS:

CATEGORY 2-SECTION 2B- PARKING

PROVISIONS OF ON-STREET PUBLIC PARKING- 3 STALLS- 3 POINTS INSTALLATION OF 3 ON-STREET PARKING STALLS REFER TO SHEET C-2.0

SECTION 2C- STORMWATER SCMS STORMWATER-BIORETENTION-5 POINTS

INSTALLATION OF BIORETENTION FOR STORMWATER CONTROL REFER TO SHEET C-2.0

SECTION 2D-BUILDING / SITE DESIGN PEDESTRIAN ORIENTED AND WALKABLE SITE DESIGN- 5 POINTS INSTALLATION OF SIDEWALK FROM JONES STREET TO PEARCES

REFER TO SHEET C-2.0

SECTION 3A- OUTDOOR ENHANCEMENT

INSTALLATION OF NATIVE SHADE TREE SPECIES- 10 POINTS
- A MINIMUM OF 10 SHADE TREES SHALL BE NATIVE IN SPECIES REFER TO SHEET C-3.0

TOTAL POINTS = 40 + 3 + 5 + 5 + 10 = 63 POINTS

REZONING CONDITIONS:

- 1. THE STEM LENGTH OF THE PARKING LOT CONNECTION TO JONES STREET WILL BE AS SHOWN ON CONDITIONAL REZONING SITE PLAN (SHEET C-2.0) AND DOES NOT MEET THE 75' MINIMUM LENGTH SET FORTH IN UDO SECTION 5.1.6.F.
- 2. THE TOTAL NUMBER OF PARKING SPACES PROVIDED FOR THE PROJECT IS 79 WHICH IS LESS THAN THE REQUIRED NUMBER OF SPACES REQUIRED IN TABLE 5.8.4.H OF THE UDO.
- 3. MODIFIED STREET BUILDING SETBACK ALONG JONES STREET TO 15'.
- 4. MODIFIED STREET YARD BUFFER BETWEEN PROPOSED BUILDING AND JONES STREET TO PROVIDE PEDESTRIAN ORIENTED PLAZA CONNECTION TO BUILDING.

DEVELOPER CG ENTERPRISES OF NC LLC 1609 WHISPERING MEADOWS DRIVE ZEBULON, NC 27597 LANDOWNER CG ENTERPRISES OF NC LLC 1609 WHISPERING MEADOWS DRIVE ZEBULON, NC 27597 **EXISTING PROPERTY DATA** SITE ADDRESS 301 JONES STREET AND 108 PEARCES ROAD PIN 2706-01-5099 & 2706-01-4224 PLANNING JURISDICTION TOWN OF ZEBULON PARCEL AREA | 0.312 + 1.603 = 1.915 ACRES EXISTING ZONING R2 EXISTING LAND USE | VACANT CURRENT DEED DB 19356 PG 637 FEMA FLOOD INSURANCE MAP 3720270600K (07-19-2022) FEMA FLOODZONE ZONE "X" RIVER BASIN | NEUSE RECEIVING STREAM UNNAMED TRIBUTARY TO LITTLE RIVER (TARPLEYS POND) STREAM INDEX - 27-57-(8.5) CLASSIFICATION - WS-V;NSW

EXISTING ZONING	R2
PROPOSED ZONING	GC-C
EXISTING SITE AREA	1.915 ACRES
R/W DEDICATION	0.06± ACRES
OTHER DEDICATION	0 ACRES
PROPOSED NET SITE AREA	1.855 ACRES
PROPOSED USE	GYMANSIUM & RETAIL
DEVELOPMEN	T STANDARDS
MAX. RESIDENTIAL DENSITY	7 UNITS / ACRE
PROPOSED RES. DENSITY	0 UNITS / ACRE
MIN. LOT AREA	6,000 SF
PROPOSED LOT AREA	80,803± SF
MIN. LOT WIDTH	50 LF
PROPOSED LOT WIDTH	111± LF
MAX. LOT COVERAGE	80%
PROPOSED LOT COVERAGE	14±%
MIN. STREET SETBACK	30 FEET
MIN. SIDE SETBACK	5 FEET
MIN. REAR SETBACK	25 FEET
MAX. BUILDING HEIGHT	50 FEET
PROPSOED BUILDING HEIGHT	LESS THAN 50 FEET
REQUIRED OPEN SPACE	3.0%
REQUIRED OPEN SPACE	2,500 SF
PROVIDED OPEN SPACE	2,502 SF
REQUIRED PARKING	1 SPACE / 200 SF (FITNESS CENTER)
	1 SPACE / 200 SF (RETAIL)
REQUIRED PARKING	17,823 NET SF FITNESS / 200 =
	89 SPACES
	3,762 NET SF RETAIL / 200
	18 SPACES
REQUIRED PARKING	99 SPACES
PROVIDED PARKING	76 SPACES
REQUIRED ADA PARKING	3 SPACES
PROVIDED ADA PARKING	3 SPACES
BICYCLE PARKING REQUIRED	108 SPACES / 20 = 6 SPACES
BICYCLE PARKING PROVIDED	6 SPACES

SITE INFORMATION TABLE

ALL CONSTRUCTION SHALL BE IN ACCORDANCE WITH THE TOWN OF ZEBULON STANDARDS AND SPECIFICATIONS

PRELIMINARY DRAWING NOT RELEASED FOR CONSTRUCTION

REVISIONS

REVISED PER TOWN OF ZEBULON 01-18-2024 REVISED PER TOWN OF ZEBULON 03-12-2024

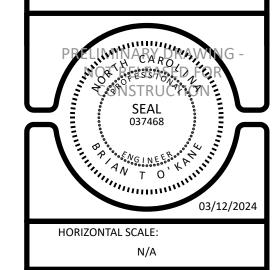
ENTERPRISES

CONDITIONAL REZONING CONCEPT PLAN

FITNE

SHEET





VERTICAL SCALE: DATE: 03/12/2024

SHEET NUMBER:

PEARCES ROAD REVISIONS (60' PUBLIC RIGHT-OF-WAY) DEVELOPER _____ REVISED PER TOWN OF ZEBULON CG ENTERPRISES OF NC LLC 01-18-2024 1609 WHISPERING MEADOWS DRIVE ======= ZEBULON, NC 27597 REVISED PER TOWN OF ZEBULON 03-12-2024 - APPROX. LOCATION OF EXISTING CURB AND GUTTER (TYP) LANDOWNER CG ENTERPRISES OF NC LLC 1609 WHISPERING MEADOWS DRIVE ZEBULON, NC 27597 **EXISTING PROPERTY DATA** SITE ADDRESS 301 JONES STREET AND 108 PEARCES ROAD PIN 2706-01-5099 & 2706-01-4224 PLANNING JURISDICTION TOWN OF ZEBULON PARCEL AREA | 0.312 + 1.603 = 1.915 ACRES EXISTING ZONING R2 EXISTING LAND USE VACANT CURRENT DEED DB 19356 PG 637 FEMA FLOOD INSURANCE MAP 3720270600K (07-19-2022) G ENTERPRISES OF NC LLC FEMA FLOODZONE ZONE "X" D₽ED BOOK: 19356 PAGE: 637 LE, KHANH Q NGUYÊN, NGOC N RIVER BASIN NEUSE PIN: 2706-01-4224 DEED BOOK: 017763 PAGE: 01091 CURRENT ZONING: R2 RECEIVING STREAM | UNNAMED TRIBUTARY TO PIN: 2706-01-4107 LITTLE RIVER (TARPLEYS POND) CURRENT ZONING: RESIDENTIAL SUBURBAN (R2) STREAM INDEX - 27-57-(8.5) CLASSIFICATION - WS-V;NSW **EXISTING CONDITIONS NOTES:** 1. EXISTING CONDITIONS WITHIN PROPERTY BOUNDARY TAKEN FROM WAKE COUNTY GIS DATA AND SHOULD BE CONSIDERED APPROXIMATE. ALL OTHER EXISTING CONDITIONS SHOWN ON THIS PLAN WERE TAKEN FROM WAKE COUNTY GIS AND ARE NOT THE RESULT OF A BOUNDARY OR TOPOGRAPHIC SURVEY UNLESS SPECIFICALLY STATED OTHERWISE. LOCATION OF EXISTING TREELINE TAKEN FROM AERIAL PHOTOGRAPHY AND SHOULD BE CONSIDERED APPROXIMATE. 4. NO ENVIRONMENTAL INVESTIGATION OR DETERMINATIONS HAVE BEEN PERFORMED BY O'KANE AND ASSOCIATES ON THE SITE. ANY AND ALL SENTERPRISES (
)9 WHISPERING ME
ZEBULON, NC 2 ENVIRONMENTAL INFORMATION SHOWN IS PRELIMINARY AND HAS NOT BEEN VERIFIED BY THE GOVERNING AGENCIES. ALL ENVIRONMENTAL WAFFLE HOUSE INC. FEATURES SHALL BE CONFIRMED BY APPROPRIATE GOVERNING AGENCY IVY IRWIN AND SURVEYED PRIOR TO CONSTRUCTION. DEED BOOK: 016017 PAGE: 01613 GAY FAMILY LIMITED PARTNERSHIP, II PIN: 2706-01-3095 DEED BOOK: 016957 PAGE: 00504 **EXISTING NATURAL FEATURES:** CURRENT ZONING: HEAVY COMMERCIAL (HC) PIN: 2706-00-3875 CURRENT ZONING: HEAVY COMMERCIAL (HC) 1. THIS PROPERTY LIES WITHIN THE NEUSE RIVER BASIN. 2. THIS PROPERTY IS LOCATED IN ZONE X, AREAS OUTSIDE THE 1% ANNUAL CHANCE FLOODPLAIN ACCORDING TO FEMA FLOOD MAPS NUMBER ► EXISTING ADJACENT PROPERTY LINE 3720270600K, DATED 07/19/2022. (TAKEN FROM GIS DATA) CONDITIONAL (TYPICAL) 3. THIS PROPERTY DRAINS TO AN UNNAMED TRIBUTARY (UT) OF THE LITTLE RIVER (TARPLEYS POND) WHICH IS A NAMED TRIBUTARY OF THE LITTLE RIVER, WHICH IS A NAMED TRIBUTARY OF THE NEUSE RIVER. REZONING **CONCEPT PLAN** GIS SOILS INFORMATION: 1. SOILS INFO. FOR THE PROJECT WAS TAKEN FROM WAKE COUNTY GIS. 2. THE SOIL BOUNDARY SHOWN IS FROM GIS DATA AND IS APPROXIMATE. 3. THE SOIL TYPES ON THIS SITE ARE: PLAN Ur- URBAN LAND (HYDROLOGIC SOIL GROUP- B) (2.3% OF SITE AREA) WgB- WEDOWEE- URBAN LAND COMPLEX, 2-6% SLOPES DONNA GREEN BUNN (HYDROLOGIC SOIL GROUP- B) RICHARD ALLEN GREEN CONDITIONS (97.7% OF SITE AREA) DEED BOOK: 012514 PAGE: 02323 PIN: 2706-01-6424 -EXISTING PROPERTY LINE (TAKEN FROM GIS DATA) CURRENT ZONING: OFFICE / INSTITUTIONAL (OI) **EXISTING ON-SITE LAND COVER TABULATION** FITNE AREA (SF) AREA (AC) % OF TOTAL DRIVE/PARKING 0.00 AC SIDEWALK/GRAVEL EXISTING PROPERTY LINE 0.00 AC 0.00% BUILDING (TAKEN FROM GIS DATA) LOCATION OF EXISTING 0.00 AC 0.00% TOTAL IMPERVIOUS AREA 0 SF (TYPICAL) **EXISTING** TREELINE 71,667 SF 1.645 AC 85.9% CG ENTERPRISES OF NC LLC GRASS/LAWN DEED BOOK: 19356 PAGE: 637 11,750 SF 0.270 AC 14.1% WOODED TOTAL PERVIOUS AREA 83,417 SF 1.915 AC 100.0% PIN: 2706-01-5099 CURRENT ZONING: R2 83,417 SF | 1.915 AC | 100.0% EXISTING CONDITIONS LEGEND EXISTING PROPERTY BOUNDARY — — EX. ADJACENT PROPERTY LINE EXISTING RIGHT-OF-WAY — EXISTING GIS PROPERTY LINE **===========**EX. CURB AND GUTTER ----EX. PAVEMENT EDGE — EXISTING ROAD STRIPE —— EXISTING GRAVEL X X X X EXISTING FENCE EXISTING TREELINE ----- EXISTING DITCH CENTERLINE ----EXISTING TOP OF BANK SCALE: 1"=20' — OH — OH — EXISTING OVERHEAD POWER — — 14— — EXISTING MINOR CONTOUR — — — — 15 — — — EXISTING MAJOR CONTOUR ——— EXISTING GIS CONTOUR ============EXISTING STORM PIPE — — EXISTING EASEMENT — ss — ss — existing sanitary sewer BENCHMARK IRON ROD FOUND (IRF) CALCULATED POINT EXISTING SIGN OR MARKER **EXISTING UTILITY POLE EXISTING GUY ANCHOR** HORIZONTAL SCALE: EXISTING LIGHT POLE 1'=20' EXISTING SANITARY MANHOLE EXISTING SANITARY CLEANOUT VERTICAL SCALE: — APPROX. LOCATION OF EXISTING FIRE HYDRANT EXISTING CURB AND GUTTER (TYP) 03/12/2024 JONES STREET SHEET NUMBER: (60' PUBLIC RIGHT-OF-WAY) PRELIMINARY DRAWING NOT RELEASED FOR CONSTRUCTION

PEARCES ROAD REVISIONS (60' PUBLIC RIGHT-OF-WAY) SITE INFORMATION TABLE EXISTING ZONING R2 REVISED PER TOWN OF ZEBULON PROPOSED ZONING | GC-C 01-18-2024 EXISTING SITE AREA 1.915 ACRES REVISED PER TOWN OF ZEBULON R/W DEDICATION 0.06± ACRES PEARCES ROAD IMPROVEMENTS 03-12-2024 OTHER DEDICATION 0 ACRES (WIDENING, CURB AND GUTTER, AND CURB & PROPOSED NET SITE AREA | 1.855 ACRES PEARCES ROAD IMPROVEMENTS — GUTTER (TYP) 10' WIDE ROAD WIDENING WITH CURB PROPOSED USE | GYMANSIUM & RETAIL (WIDENING, CURB AND GUTTER, AND AND GUTTER REQUIRED ALONG PEARCES 15' STREET YARD BUFFER DEVELOPMENT STANDARDS 10' WIDE ROAD WIDENING WITH CURB AND GUTTER REQUIRED ALONG PEARCES MAX. RESIDENTIAL DENSITY | 7 UNITS / ACRE - SIDEWALK EASEMENT PROPOSED RES. DENSITY 0 UNITS / ACRE 30' STREET BLDG. SETBACK MIN. LOT AREA 6,000 SF PROPOSED LOT AREA 80,803± SF MIN. LOT WIDTH 50 LF PROPOSED 6'-TALL OPAQUE PROPOSED LOT WIDTH | 111± LF FENCE MAX. LOT COVERAGE | 80% PROPOSED LOT COVERAGE | 14±% MIN. STREET SETBACK 30 FEET MIN. SIDE SETBACK 5 FEET MIN. REAR SETBACK | 25 FEET MAX. BUILDING HEIGHT | 50 FEET PROPSOED BUILDING HEIGHT | LESS THAN 50 FEET REQUIRED OPEN SPACE | 3.0% REQUIRED OPEN SPACE | 2,500 SF TALL OPAQUE LE, KHANH Q NGUYEN, NGOC N PROVIDED OPEN SPACE 2,502 SF FENCE DEED BOOK: 017763 PAGE: 01091 REQUIRED PARKING | 1 SPACE / 200 SF (FITNESS CENTER) PIN: 2706-01-4107 1 SPACE / 200 SF (RETAIL) CURRENT ZONING: RESIDENTIAL SUBURBAN (R2) REQUIRED PARKING | 17,823 NET SF FITNESS / 200 = 89 SPACES 3,762 NET SF RETAIL / 200 18 SPACES 8' WIDE REQUIRED PARKING 99 SPACES CONCRETE PROVIDED PARKING 76 SPACES SIDEWALK REQUIRED ADA PARKING 3 SPACES PROVIDED ADA PARKING 3 SPACES BICYCLE PARKING REQUIRED | 108 SPACES / 20 = 6 SPACES BICYCLE PARKING PROVIDED 6 SPACES SITE PLAN NOTES: PROPOSED 6'── − 30.0' — SENTERPRISES (
)9 WHISPERING ME
ZEBULON, NC 2 N/F TALL OPAQUE 1. CONTRACTOR SHALL CONFIRM THAT ALL REQUIRED PERMITS AND WAFFLE HOUSE INC. FENCE APPROVALS HAVE BEEN OBTAINED FOR THE PROPOSED CONSTRUCTION. IVY IRWIN **— 20.0'** BEGINNING ANY ASPECT OF CONSTRUCTION OR FABRICATING ANY ITEM DEED BOOK: 016017 PAGE: 01613 PRIOR TO RECEIVING ALL PLANS AND APPROPRIATE DOCUMENTATION OF GAY FAMILY LIMITED PARTNERSHIP, II APPROVAL SHALL CAUSE THE CONTRACTOR TO ASSUME FULL PIN: 2706-01-3095 DEED BOOK: 016957 PAGE: 00504 RESPONSIBILITY FOR ANY SUBSEQUENT MODIFICATIONS TO THEIR WORK. CURRENT ZONING: HEAVY COMMERCIAL (HC) PIN: 2706-00-3875 CURRENT ZONING: HEAVY COMMERCIAL (HC) 2. THE CONTRACTOR SHALL CONFIRM THAT ALL THE CONSTRUCTION MATERIALS ARE IN ACCORDANCE WITH THE PERMITS ISSUED AND THE LATEST APPLICABLE FEDERAL, STATE, COUNTY AND LOCAL CODES. IN THE PARKING EVENT OF CONFLICT BETWEEN ANY OF THESE STANDARDS, 6 SPACES SPECIFICATIONS, OR PLANS, THE MOST STRINGENT SHALL GOVERN. CONDITIONAL SPACE 2,850 SF REZONING (OUTDOOR EXERCISE / 30' TYPE D BUFFERYARD PLAYGROUND) **CONCEPT PLAN** (REDUCED WITH OPAQUE FENCE) - VEHICULAR CONNECTION TO ADJACENT PROPERTY GUTTER (TYP) 10' TYPE A BUFFERYARD DONNA GREEN BUNN RICHARD ALLEN GREEN DEED BOOK: 012514 PAGE: 02323 SITE PIN: 2706-01-6424 DUMPSTER ENCLOSURE -CURRENT ZONING: OFFICE / INSTITUTIONAL (OI) (MATERIALS TO MATCH PROPOSED MATERIALS OF THE FITNE PRIMARY BUILDING STRUCTURE) CONCEPTUAL VISIBILITY FITNESS CENTER GUTTER (TYP) CROSSWALK SPACE -ASPHALT PARKING SITE PLAN LEGEND - - PROPOSED LOT LINE ---- BUILDING SETBACK / MBL PROPOSED CURB AND GUTTER PROPOSED EDGE OF PAVEMENT PROPOSED EDGE OF SIDEWALK PROPOSED BUILDING FACE PROPOSED PARKING STRIPE — — — — — PROPOSED EASEMENT SCALE: 1"=20' -ASPHALT PARKING GUTTER (TYP) FIRST FLOOR TENANT "A" | FIRST FLOOR TENANT "B" PROPOSED CONCRETE 1,964± SF SERVICE RETAIL | 1,988± SF SERVICE RETAIL GUTTER (TYP) (2nd FLOOR GYM SPACE) (2nd FLOOR GYM SPACE) PROPOSED ASPHALT PAVEMENT -SEAT WALLS AND ENHANCED LANDSCAPING PROPOSED BUILDING DISTANCE TRIANGLE 15' STREET BLDG. SETBACK **FUTURE BUILDING** 15' STREET BLDG. SETBACK PROPOSED ON-STREET PARKING -CONCRETE PROPOSED SIDEWALK PROPOSED GRAVEL HORIZONTAL SCALE: 1'=20' VERTICAL SCALE: **CONCRETE** CONCRETE PROPOSED 2' WIDE SIDEWALK | 03/12/2024 JONES STREET IMPROVEMENTS __ 10'x70' SIGHT 5' WIDE ➤ (WIDENING, CURB AND GUTTER, AND DISTANCE JONES STREET **└**CONCRETE TRIANGLE SIDEWALK) (60' PUBLIC RIGHT-OF-WAY) SHEET NUMBER: 8' ROAD WIDENING SIDEWALK 8' ROAD WIDENING WITH CURB AND GUTTER REQUIRED ALONG JONES STREET REQUIRED ALONG JONES STREET PRELIMINARY DRAWING _____ NOT RELEASED FOR CONSTRUCTION

REVISIONS PEARCES ROAD REVISED PER TOWN OF ZEBULON (60' PUBLIC RIGHT-OF-WAY) 01-18-2024 REVISED PER TOWN OF ZEBULON _____ 03-12-2024 PROPOSED 6'— TALL OPAQUE FENCE DEVELOPER SHALL MEET WITH THE TOWN OF ZEBULON PLANNING STAFF TO EVALUATE THE POTENTIAL TO SAVE TREES WITHIN 30' STREET BLDG. SETBACK THE BUFFERYARD ALONG THE NORTHERN PROPERTY LINE DURING
THE REVIEW OF THE PROJECTS
CONSTRUCTION PLANS. LE, KHANH Q NGUYEN, NGOC N DEED BOOK: 017763 PAGE: 01091 PIN: 2706-01-4107 CURRENT ZONING: RESIDENTIAL SUBURBAN (R2) PROPOSED 6'TALL OPAQUE UNDERSTORY WAFFLE HOUSE INC. IVY IRWIN DEED BOOK: 016017 PAGE: 01613 GAY FAMILY LIMITED PARTNERSHIP, II PIN: 2706-01-3095 DEED BOOK: 016957 PAGE: 00504 CURRENT ZONING: HEAVY COMMERCIAL (HC) PIN: 2706-00-3875 CURRENT ZONING: HEAVY COMMERCIAL (HC) CONDITIONAL REZONING OUTDOOR OPEN SPACE 2,850 SF (OUTDOOR EXERCISE) CONCEPT PLAN 30' TYPE D BUFFERYARD PLAYGROUND) (REDUCED WITH OPAQUE FENCE) LANDSCAPE PLAN 0000000000 0 00/0000 -10' TYPE A BUFFERYARD DONNA GREEN BUNN RICHARD ALLEN GREEN DEED BOOK: 012514 PAGE: 02323 PIN: 2706-01-6424 CURRENT ZONING: OFFICE / INSTITUTIONAL (OI) FOUNDATION PLANTINGS
(COMBINATION OF SHRUBS
AND ORNAMENTAL GRASSES) FENCED KID CONCEPTUAL FITNESS CENTER SPACE NOTE: FOUNDATION PLANTINGS ARE REQUIRED IN ACCORDANCE WITH UDO SECTION 5.6.11 ALONG ALL BUILDING FACES VISIBLE FROM THE RIGHT-OF-WAY PLANT SYMBOL LEGEND: SCALE: 1"=20' FIRST FLOOR TENANT "A" | FIRST FLOOR TENANT "B" 1,964± SF SERVICE RETAIL 1,988± SF SERVICE RETAIL 0 (2nd FLOOR GYM SPACE) (2nd FLOOR GYM SPACE) LARGE NATIVE SHADE TREE UNDERSTORY TREE - ASPHALT PARKING PEDESTRIAN PLAZA WITH
FOUNDATION PLANTINGS
(COMBINATION OF SHRUBS **EVERGREEN SHRUB** AND ORNAMENTAL GRASSES CANOPY TREE / STREET TREE 000000 HORIZONTAL SCALE: VERTICAL SCALE: 03/12/2024 5' WIDE CONCRETE SIDEWALK SHEET NUMBER: _PROPOSED RIGHT-OF-WAY C-3.0 JONES STREET PRELIMINARY DRAWING (60' PUBLIC RIGHT-OF-WAY) NOT RELEASED FOR CONSTRUCTION



HAGER**SMITH**

3.15.24



Conditional Rezoning of 301 Jones Street and 108 Pearces Road

Neighborhood Meeting Report

Meeting Held October 30, 2023

A neighborhood meeting was held as required by the Town of Zebulon Unified Development Ordinance to discuss the proposed conditional rezoning of two properties located at 301 Jones Street and 108 Pearces Road. The property considered for rezoning consists of two parcel and 1.915 acres. The meeting was held at the existing 24/7 fitness center located a 538 West Gannon Avenue in Zebulon, NC 27597. The meeting was held from 5:00 PM to 7:00 PM. All property owners within 300 feet of the subject properties were invited to attend.

Attached to this report are the following:

Exhibit A - A copy of the neighborhood meeting notice.

Exhibit B - A copy of the required mailing list for the meeting invitations.

Exhibit C - The sign in sheet showing the meeting attendance.

Exhibit D – A summary of items discussed.

Exhibit E – The meeting agenda and items presented.

Exhibit F – Affidavit of Conducting the Neighborhood Meeting.

Exhibit A – Neighborhood Meeting Notice



Dear Neighbor:

INFORMATION PACKET FOR NEIGHBORHOOD MEETINGS

NOTICE OF NEIGHBORHOOD MEETING

This document is a public record under the North Carolina Public Records Act and may be published on the Town's website or disclosed to third parties.

You are invited to a neighborhood meeting to review and discuss the development proposal at:

301 Jones Street and 108 Pearces Road	2706-01-5099 and 2706-01-4224
(Address)	(Pin Numbers)
way for the applicant to discuss the project ar neighborhood organizations before the submittal opportunity to raise questions and discuss any co submitted. Once an application has been submit	orhood Meeting procedures. This meeting is intended to be a not review the proposed plans with adjacent neighbors and of an application to the Town. This provides neighbors an oncerns about the impacts of the project before it is officially itted to the Town, it may be tracked using the Interactive in website at https://www.townofzebulon.org/services/planning.
A Neighborhood Meeting is requested because thi □ Conditional Rezoning □ Planned Unit Development □ Site Plan within the Downtown Core or Do □ Zoning Map Amendment (results in more in □ Special Use Permit (Quasi-Judicial Hearing) *Quasi-Judicial Hearing: The Board of Comm	owntown Periphery Zoning Districts intensive uses or increased density)
The following is a description of the proposed (als Refer to attached site plan. The main proposed use is a fitness center to	
Estimated Submittal Date: November 1, 2023	
MEETING INFORMATION: Property Owner(s) Name(s) CG Enterprises of NC LLC	
Applicant(s) O'Kane and Associates - Contact - Brian O'Kane	e representing CG Enterprises of NC LLC
Contact Information (e-mail/phone) brian@okaneano	dassociates.com / 252-702-1910
Meeting Address: 538 W. Gannon Avenue , Zebulon, NC 27	597
Date of Meeting: Monday, October 30, 2023	
Time of Meeting: 5:00 PM - 7:00 PM	

**Meetings shall occur between 5:00 p.m.-9:00 p.m. on a Monday through Thursday (excluding Town recognized holidays). If you have questions about the general process for this application, please contact the Planning Department at 919-823-1809. You may also find information about the

Zebulon Planning Department and on-going planning efforts at https://www.townofzebulon.org/services/planning



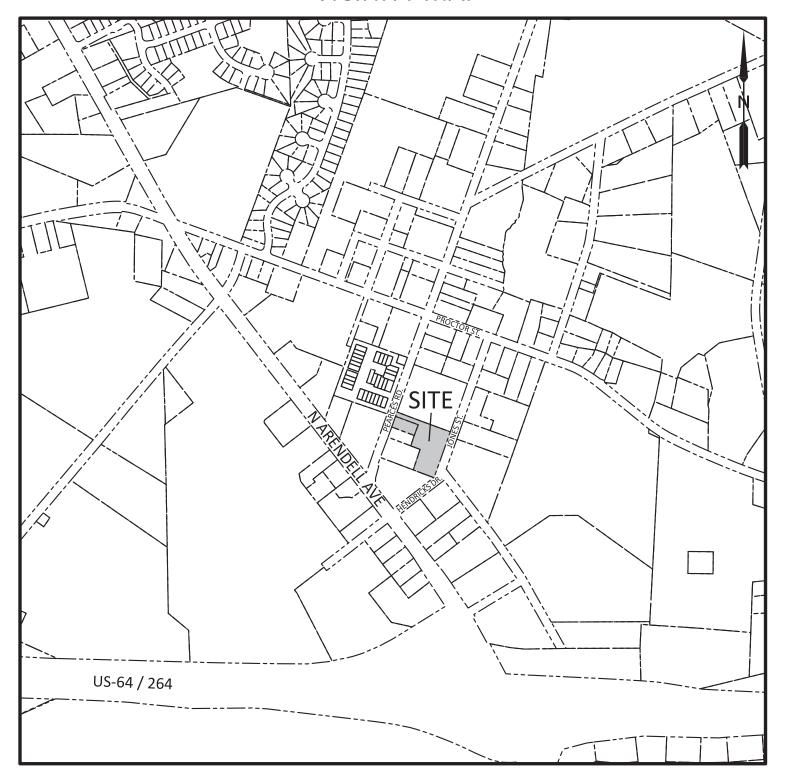
INFORMATION PACKET FOR NEIGHBORHOOD MEETINGS

PROJECT CONTACT INFORMATION

This document is a public record under the North Carolina Public Records Act and may be published on the Town's website or disclosed to third parties.

Development Contacts:			
Project Name: 24/7 Fitness		Zoning: Proposed SC	
Location: 301 Jones Street and 1	08 Pearces Road		
Property PIN(s): 2706-01-5099	and 2706-01-4224	Acreage/Square Feet: 1.7 Acres	
Property Owner: CG Enterprise	es of NC LLC		
Address: 1609 Whispering Meado	ows Drive		
City: Zebulon	State: NC	Zip: 27597	
Phone:		Email:	
Developer: CG Enterprises of NC	CLLC		
Address: 1609 Whispering Meado	ows Drive		
City: Zebulon	State: NC	Zip: 27597	
Phone:	Fax:	Email:	
Engineer: O'Kane and Associates	, PLLC (Contact - Brian O'K	(ane)	
Address: 107 Union Drive, Suite 2	202		
City: Washington	State: NC	Zip: 27889	
Phone: 252-702-1910	Fax:	Email: brian@okaneandassociates.com	
Builder (if known):			
Address:			
City:	State:	Zip:	
Phone:	Fax:	Email:	

VICINITY MAP



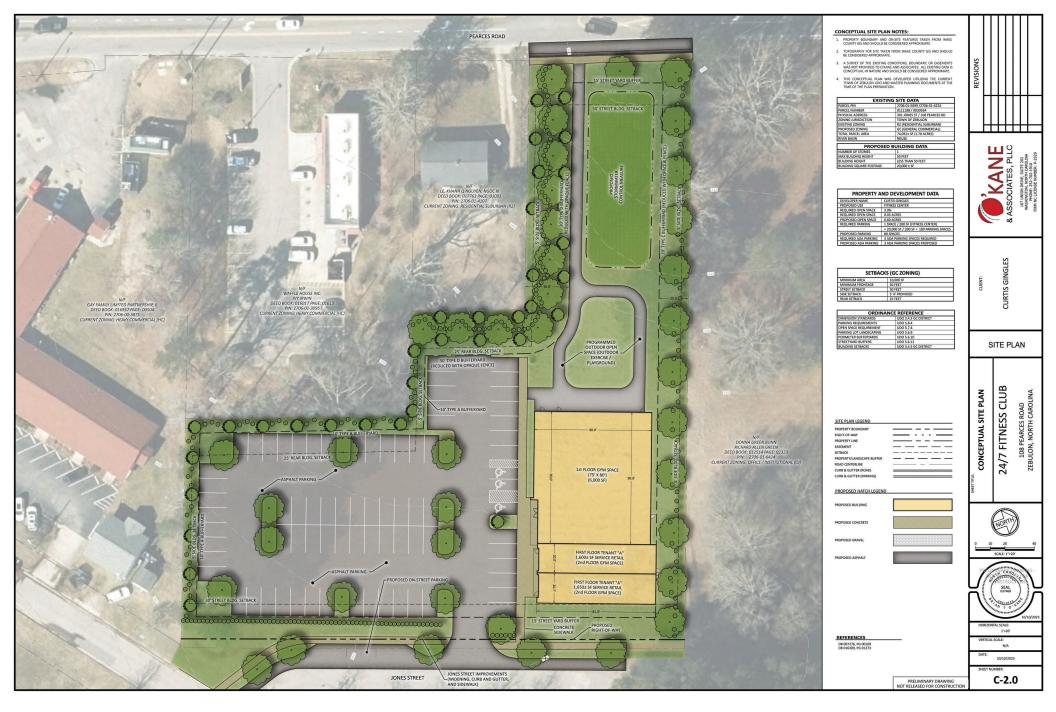


Exhibit B – Notice Mailing List



Exhibit C – Meeting Attendance



INFORMATION PACKET FOR **NEIGHBORHOOD MEETINGS**

NEIGHBORHOOD MEETING SIGN-IN SHEET:

This document is a public record under the North Carolina Public Records Act and may be published on the Town's website or disclosed to third parties.

Project Name: 24/7 FITNESS CLVB	
Meeting Address: 538 W. GANYON AVENUE, ZEBULAN,	INC 27597
Date of Meeting: MONOA1, OCTOBER 30 th	Time of Meeting:
Property Owner(s) Names: CG ENTERPRIES OF HC CLC	
Applicants: CC ENTERPRISES OF NC UC	
Please print your name below, state your address and/or affiliation with a neighb	

number and email address. Providing your name below does not represent support or opposition to the project; it is for documentation purposes only.

		~		
	Name/ Organization	Address	Phone#	E-mail
1	Kelly Straugher-Five Cou	unty Specialists	919-880-6615	Kstraughn Cfivecounty
2	John Straughn-Five Con Donna Blean		919-269-62	37 descenn 224082 specialis
3	3, 1, 1, 1, 1, 1, 1, 1, 1, 1, 1, 1, 1, 1,			Kstraughn Cfivecounty 33 dbienn 224083 Specialis Dells outh.
4			6	
5				
6				
7				
8				
9				
10				
11				
12		3		
13				
14				
15				
16				
17				
18				
19				
20				
21				
22				
23				
24				
25				

Attach Additional Sheets If Necessary.

Exhibit D - Items Discussed

Attachment 1 CZ 2024-01

INFORMATION PACKET FOR NEIGHBORHOOD MEETINGS

SUMMARY OF DISCUSSION FROM THE NEIGHBORHOOD MEETING This document is a public record under the North Carolina Public Records Act and may be published on the Town's website or disclosed to third Project Name: 247 Fitness Club Meeting Address: 538 W. Gannon Avenue, Zebulon, NC 27597 Time of Meeting: 5-7 PM Date of Meeting: <u>10/30/2023</u> Property Owner(s) Names: CG Enterprises of NC LLC Applicants: O'Kane and Associates, PLLC Please summarize the questions/comments and your response from the Neighborhood Meeting in the spaces below (attach additional sheets, if necessary). Please state if/how the project has been modified in response to any concerns. The response should not be "Noted" or "No Response". There has to be documentation of what consideration the neighbor's concern was given and justification for why no change was deemed warranted. Kelly Straughn asked what the plans were for Jones Street with this Question/ Concern #1 project. Jones Street will be widened and curb and gutter and sidewalk installed Applicant Response: along the frontage of the property and parallel parking will be installed. Question/ Concern #2 Applicant Response: Ouestion/ Concern #3 Applicant Response: Question/ Concern #4 Applicant Response:

Exhibit E



24/7 Fitness Club – 301 Jones Street & 108 Pearces Road

Town of Zebulon, NC

Meeting Location - 538 W. Gannon Avenue, Zebulon, NC 27597

Meeting Date – Monday, October 30, 2023

Meeting Time – 5:00 PM – 7:00 PM

Meeting Agenda -

- 1. Welcome and Introductions 5:00 PM
- 2. Meeting Purpose
- 3. Conditional Rezoning Process
- 4. Project Description
- 5. Questions and Answers
- 6. Ajournment 7:00 PM

Please sign in on one of the attendee sign-in sheets provided. Handouts of the conceptual site plan are available and located beside the sign-in sheet.

Exhibit F

Attachment 1 CZ 2024-01

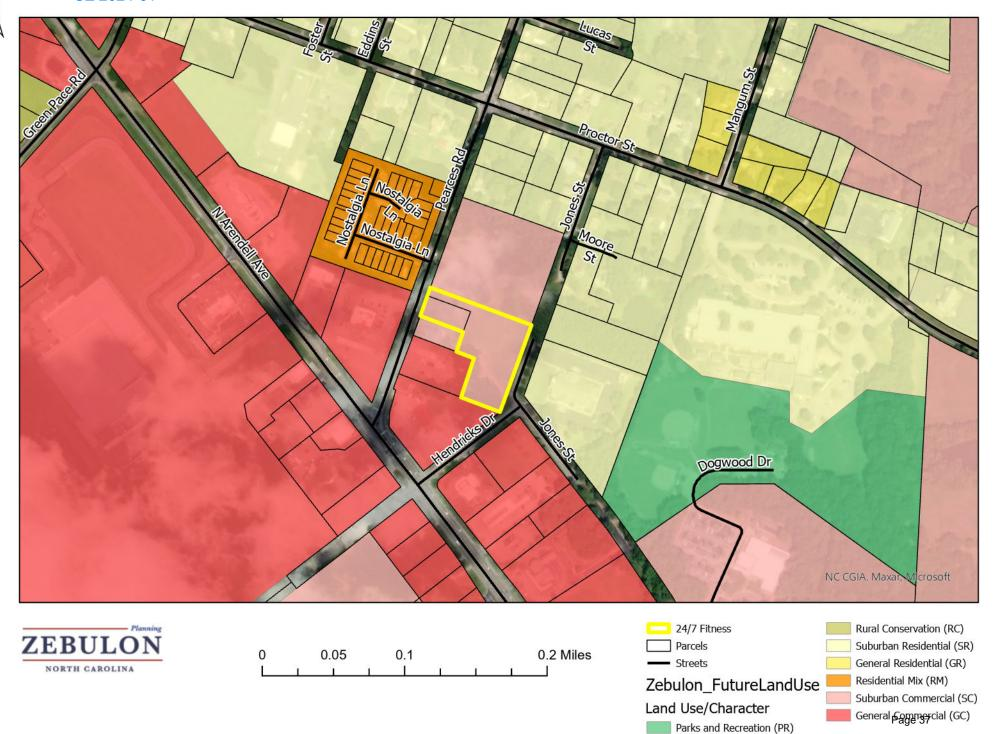
INFORMATION PACKET FOR NEIGHBORHOOD MEETINGS



AFFIDAVIT OF CONDUCTING A NEIGHBORHOOD MEETING, SIGN-IN SHEET AND ISSUES/RESPONSES SUBMITTAL

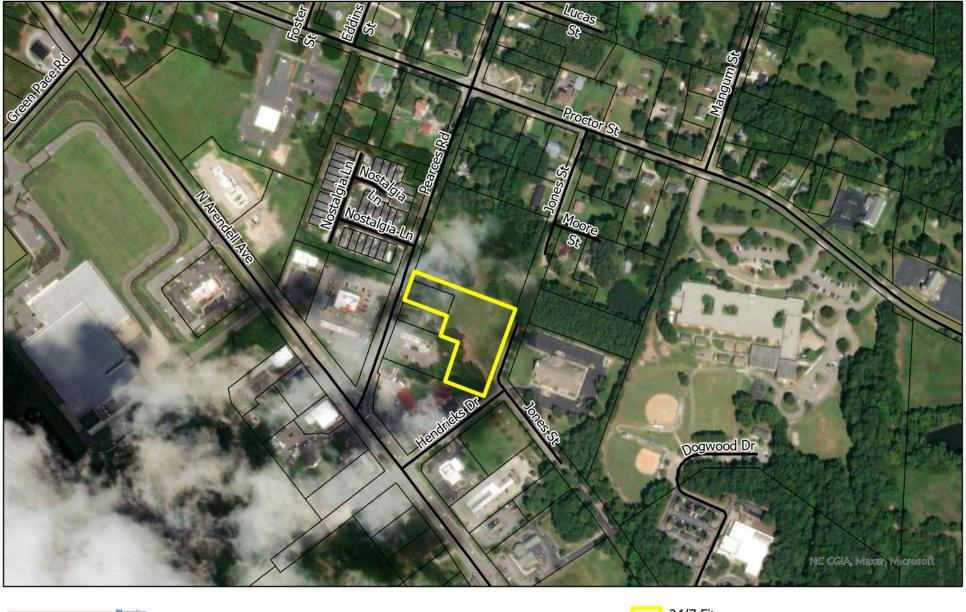
This document is a public record under the North Carolina Public Records Act and may be published on the Town's website or disclosed to third parties.
I, Brian O'Cane, do hereby declare as follows:
Print Name
1. I have conducted a Neighborhood Meeting for the proposed Rezoning, Major Site Plan, Master Subdivision Plan, or Special Use Permit.
2. The meeting invitations were mailed to the Zebulon Planning Department, all property owners within 750 feet of the subject property and any neighborhood association that represents citizens in the area via first class mail a minimum of 10 days in advance of the Neighborhood Meeting.
3. The meeting was conducted at 538 W. Gannon Avenue, Zebulon, NC 27597 (location/address) on [0/30/2023] (date) from 5:00 PM (start time) to 7:00 PM (end time).
4. I have included the mailing list, meeting invitation, sign-in sheet, issue/response summary, and zoning map/reduced plans with the application.
5. I have prepared these materials in good faith and to the best of my ability.
11/1/2023 By: Buil O'lum Date
STATE OF <u>Reaufort</u>
Sworn and subscribed before me,
SEAL Motory Public Beaufort Notory Public
SEAL Motory Public My County O5-03-2026 Print Name
Print Name
My Commission Expires: 5/3/23

Future Land Use




Aerial Map

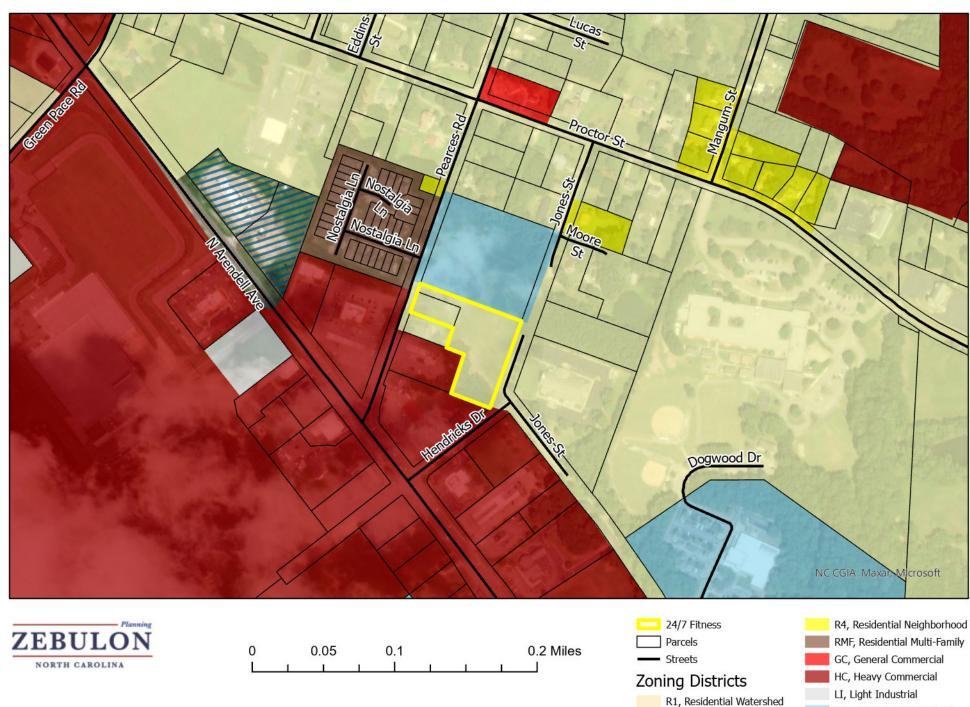








Zoning Map



OI, Office and Institutional

ZZ, Conditional Zoning

R2, Residential Suburban



View of the site from Jones Street.

Attachment 5 CZ 2024-01



View of the site from Pearces Road.

UTILITY ALLOCATION POLICY COMPLIANCE:

BASE POINTS:

SINGLE USE RETAIL- 40 POINTS

REFER TO SHEET C-2.0

BONUS POINTS:

CATEGORY 2-SECTION 2B- PARKING PROVISIONS OF ON-STREET PUBLIC PARKING- 3 STALLS- <u>3 POINTS</u>

- INSTALLATION OF 3 ON-STREET PARKING STALLS
- REFER TO SHEET C-2.0

SECTION 2C- STORMWATER SCMS STORMWATER- BIORETENTION- 5 POINTS

- INSTALLATION OF BIORETENTION FOR STORMWATER CONTROL
- REFER TO SHEET C-2.0

SECTION 2D- BUILDING / SITE DESIGN
PEDESTRIAN ORIENTED AND WALKABLE SITE DESIGN- 5 POINTS

- INSTALLATION OF SIDEWALK FROM JONES STREET TO PEARCES ROAD
- REFER TO SHEET C-2.0

SECTION 3A- OUTDOOR ENHANCEMENT INSTALLATION OF NATIVE SHADE TREE SPECIES- 10 POINTS

- A MINIMUM OF 10 SHADE TREES SHALL BE NATIVE IN SPECIES
- REFER TO SHEET C-3.0

TOTAL POINTS = 40 + 3 + 5 + 5 + 10 = 63 POINTS



CASE # CZ 2024-01 GeoCivics# 1163611 - 24/7 Fltness

PROJECT ADDRESS 301 Jones St / 108 Pearces Rd

PIN NUMBER: 2706014224

HEARING DATE: April 8, 2024

State of North Carolina	
County of Wake	
this day ofApril known to me to be a credible person and of la deposes and says:	on 20 24 , personally appeared Michael J. Clark, wful age, who being by me first duly sworn, on his oath,
Public Notice Procedures have been complete	tor for the Town of Zebulon, affirm that the following d in accordance with applicable North Carolina General ment Ordinance Section 2.3.6 have been satisfied for the
 Advertisement in a Paper of General C dates 3/29 & 4/5/2024) 	
Michael J. Clark, AICP, CNU-A	Date
Subscribed and sworn to before me, this	day of April 2024. 8. McKinney Worner
[signature of Notary]	[printed name of Notary]
NOTARY PUBLIC	
My commission expires: May 23	20.27.

Notice of Public Hearing

Notice is hereby given pursuant to the provisions of Article 2.2.6 of the Town of Zebulon Unified Development Ordinance that a public hearing will be held on **April 8, 2024 at 6:00 PM** at the **Zebulon Municipal Complex, 1003 N. Arendell Avenue**, and will be conducted by the Board of Commissioners and Planning Board of the Town of Zebulon for the purpose of considering the following items:

GeoCivics Project Number 1163611 - CZ 2024-01 - 24/7 Fitness Club (301 Jones St / 108 Pearces Rd)

PIN # 2706014224. A request by Brian O'Kane on behalf of the property owner CG Enterprises of NC LLC, for a Conditional Rezoning to the General Commercial Conditional (GC-C) zoning district for the development of a Fitness Center and Retail Use, Other.

Public comments may be submitted to Deputy Town Clerk Stacie Paratore at SParatore@TownofZebulon.org no later than 12:00 Noon on the day of the hearing to be read into the record. Links will be provided along with the full application packet and documentation on the Planning Department web page at https://www.townofzebulon.org/departments/planning/public-hearing-information For questions or additional information, please contact us at (919) 823-1816.

Wake Weekly March 29th & April 5th



Owner	Mailing Address 1	Mailing Address 2	Mailing Address 3
MANDAL, ABIR K	101 NOSTALGIA LN	ZEBULON NC 27597-6871	
KIMBALL, ROBERT LEE JR KIMBALL, ELIZABETH ANNE	101 SCHAFFER CLOSE	CARY NC 27518-9761	
WHITE, AMESHA	102 NOSTALGIA LN	ZEBULON NC 27597-6870	
SILVER, RODERICK N	103 NOSTALGIA LN	ZEBULON NC 27597-6871	
HEMPHILL, ANDREW SCOTT	105 NOSTALGIA LN	ZEBULON NC 27597-6871	
SPELLER, JULIAN THOMAS TRUSTEE SPELLER, BRENDA AYERS TRUSTEE	106 E LEE ST	ZEBULON NC 27597-2426	
CARAPELLE, BEVERLY L	106 NOSTALGIA LN	ZEBULON NC 27597-6870	
WILSON, SHELIA COUNCIL	107 NOSTALGIA LN	ZEBULON NC 27597-6871	
MOSS, KIMBERLY HOCUTT EXECUTOR THE ESTATE OF EVA D HOCUTT	10704 THORNBURY CREST CT	RALEIGH NC 27614-7845	
GILLEENY, RYAN GILLEENY, KYNDRA	109 NOSTALGIA LN	ZEBULON NC 27597-6871	
RAYBON, MYRNA JOHNSON	111 E MERLIN DR	KNIGHTDALE NC 27545-9545	
DAUPHINAIS, STEPHANIE DAUPHINAIS, PAUL B	111 NOSTALGIA LN	ZEBULON NC 27597-6871	
HARPER, MARTHA ANN	113 NOSTALGIA LN	ZEBULON NC 27597-6871	
BLFAMILYTRUST	1188 COCO PALMS DR	EL CAJON CA 92020-7873	
WAKE COUNTY BOARD OF ALCOHOLIC CONTROL	1212 WICKER DR	RALEIGH NC 27604-1428	
EDDINS OIL COMPANY INC	1301 N ARENDELL AVE	ZEBULON NC 27597-8733	
WAKELON TOWNHOMES HOMEOWNERS ASSN INC	13037 NC HIGHWAY 39	ZEBULON NC 27597-8028	
COOK OUT-ZEBULON INC	15 LAURA LN STE 300	THOMASVILLE NC 27360-5865	
COOK OUT-ZEBULON INC	15 LAURA LN STE 300	THOMASVILLE NC 27360-5865	
CG ENTERPRISES OF NC LLC	1609 WHISPERING MEADOWS DR	ZEBULON NC 27597-7367	
CG ENTERPRISES OF NC LLC	1609 WHISPERING MEADOWS DR	ZEBULON NC 27597-7367	
HOWLAND, LISA	1745 WHISPERING MEADOWS DR	ZEBULON NC 27597-7369	
UNDERHILL, KAREN	201 NOSTALGIA LN	ZEBULON NC 27597-6873	
BINDER, TINA H BINDER, MICHAEL I	205 NOSTALGIA LN	ZEBULON NC 27597-6873	
SCHILLING, DOMENICK CAIN, LORI	207 NOSTALGIA LN	ZEBULON NC 27597-6873	
MACHACEK, JOHN D MACHACEK, ELLEN G	209 NOSTALGIA LN	ZEBULON NC 27597-6873	
KUHN, GERALD G KUHN, YARITZA	211 NOSTALGIA LN	ZEBULON NC 27597-6873	
BLACKWELL, EMILY	213 NOSTALGIA LN	ZEBULON NC 27597-6873	
DUNSTON, MAURICE	215 NOSTALGIA LN	ZEBULON NC 27597-6873	
CREECH, HEDY JORDAN, YVONNE MARTIN	217 NOSTALGIA LN	ZEBULON NC 27597-6873	
MORI, MARLEN	219 NOSTALGIA LN	ZEBULON NC 27597-6873	
CROHAN, DONNAL FRANCIS PATRICK II	2474 WALNUT ST # 232	CARY NC 27518-9212	

11	11	1	
WEST, MICHAEL PARKER, COURTNEY	301 NOSTALGIA LN	ZEBULON NC 27597-6875	
VORYS, NANCY YORK	303 NOSTALGIA LN	ZEBULON NC 27597-6875	
GUEVARA, BETHANN M	304 NOSTALGIA LN	ZEBULON NC 27597-6874	
MATALUCCI, MATTHEW PACE, GINA	305 NOSTALGIA LN	ZEBULON NC 27597-6875	
INGRAM, BIELCA INGRAM, WILLIAM	308 NOSTALGIA LN	ZEBULON NC 27597-6874	
WAKEFIELD CENTRAL BAPTIST CHURCH	308 PROCTOR ST	ZEBULON NC 27597-8718	
ROBERTS, JAMES T	309 NOSTALGIA LN	ZEBULON NC 27597-6875	
PAUL, BETTY	311 NOSTALGIA LN	ZEBULON NC 27597-6875	
LE, KHANH Q NGUYEN, NGOC N	3715 HINTON GROVE PL	RALEIGH NC 27604-5058	
PEARCE, CONNIE M	400 PROCTOR ST	ZEBULON NC 27597-8720	
BMSS1	404 JONES ST	ZEBULON NC 27597-8708	
TWP PCP ZEB RETAIL LLC	445 BISHOP ST NW	ATLANTA GA 30318-4303	
MATTSON, ASHLEY M	460 JONES ST	ZEBULON NC 27597-8708	
TRI ARC FOOD SYSTEMS INC	4905 WATERS EDGE DR	RALEIGH NC 27606-2405	
DVM SERVICES REALTY LLC LNP INC	4935 RALEIGH ROAD PKWY W	WILSON NC 27896-9701	
ROJAS, DAYRA RODRIGUEZ, ERICK INSUA	504 PROCTOR ST	ZEBULON NC 27597-8722	
JAMES, DEVIN MOHAMMED, RESHMA	506 PROCTOR ST	ZEBULON NC 27597-8722	
BUNN, HENRY A JR BUNN, SHEILA P	507 PROCTOR ST	ZEBULON NC 27597-8723	
LONG, EMILY ANN	600 MOORE ST	ZEBULON NC 27597-8700	
ASCENCIO, JOSE ETAL ASCENCIO, CELIA GONZALEZ	600 PROCTOR ST	ZEBULON NC 27597-8724	
SANTANA, LEONEL	602 MOORE ST	ZEBULON NC 27597-8700	
BUNN, DONNA GREEN GREEN, RICHARD ALLEN	603 BRANTLEYTOWN RD	ZEBULON NC 27597-6021	
POWERS, STEPHEN GREGORY II DICESARE, MAGGIE MARIE	604 PROCTOR ST	ZEBULON NC 27597-8724	
VASQUEZ, JOSE ARMANDO GUZMAN VASQUEZ, MARIA I	608 PROCTOR ST	ZEBULON NC 27597-8724	
NOBLE, TODD JAMES YOUNGKIN, LAURYN	612 PROCTOR ST	ZEBULON NC 27597-8724	
BERUBE, TAD ARTHUR	8721 ZEIGLER DR	KNIGHTDALE NC 27545-7466	
JTSJ INC	9107 S TRYON ST STE F	CHARLOTTE NC 28273-3125	
WAFFLE HOUSE INC	IVY IRWIN	5986 FINANCIAL DR	NORCROSS GA 30071-2949
LNPINC	PARRISH REALTY C/O RENEE BAKER	PO BOX 1128	ZEBULON NC 27597-1128
PARRISH, RENEE L	PARRISH REALTY C/O RENEE BAKER	PO BOX 1128	ZEBULON NC 27597-1128
PARRISH REALTY CO OF ZEBULON INC	PARRISH REALTY CO OF ZEBULON INC	2072 EARPSBORO RD	ZEBULON NC 27597-6896
PARRISH REALTY CO OF ZEBULON INC	PARRISH REALTY CO OF ZEBULON INC	2072 EARPSBORO RD	ZEBULON NC 27597-6896

EPARK LLC	PO BOX 10907	GOLDSBORO NC 27532-0907	
EGGIMANN, PETER EGGIMANN, DEVERA	PO BOX 1629	WENDELL NC 27591-1629	
TRUIST BANK	PO BOX 167	WINSTON SALEM NC 27102-0167	
STATE EMPLOYEES CREDIT UNION	PO BOX 26807	RALEIGH NC 27611-6807	
STATE EMPLOYEES CREDIT UNION	PO BOX 26807	RALEIGH NC 27611-6807	
OLDE HERITAGE PROPERTIES LLC	PO BOX 40	ZEBULON NC 27597-0040	
PURO DESCANSANDO PARTNERS II LP DESCANSANDO PARTNERS LP	PO BOX 4792	COVINA CA 91723-4792	
COOK OUT-ZEBULON INC	PO BOX 698	THOMASVILLE NC 27361-0698	
SPEEDWAYLLC	PROPERTY TAX DEPT	539 S MAIN ST	FINDLAY OH 45840-3229
WAKE CNTY BOARD OF EDUCATION	RE SERVICES DIRECTOR	1551 ROCK QUARRY RD	RALEIGH NC 27610-4145
CHURCH OF JESUS CHRIST OF LATTER-DAY	TAX ADM DIV 521-6575	50 E NORTH TEMPLE RM 2225	SALT LAKE CITY UT 84150-0022
WAKE COUNTY	WAKE COUNTY ATTORNEY'S OFFICE	PO BOX 550	RALEIGH NC 27602-0550